© Crown copyright and database rights 2017 Ordnance Survey. LB Redbridge 100017755

4 12

B G un Wordnero

8

8

0

0

0

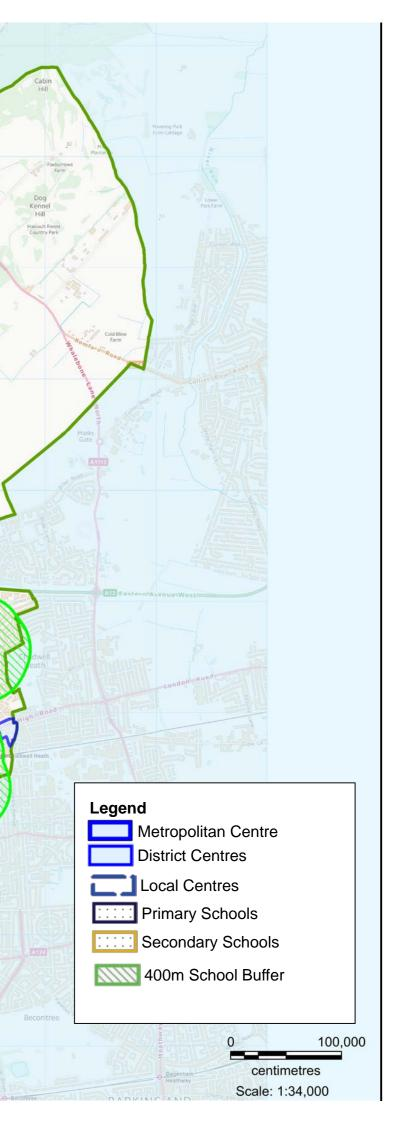
D

0

0

2

0



 \bigcirc

D

D

o D

-

B

P

0

007

3

Ð

0

D

0

0

0

00

9

© Crown copyright and database rights 2017 Ordnance Survey. LB Redbridge 100017755

4 17

B G

8

8

699

0

0

0

0

0



0.2.

3

D

0

D

D

O D

B

P

0

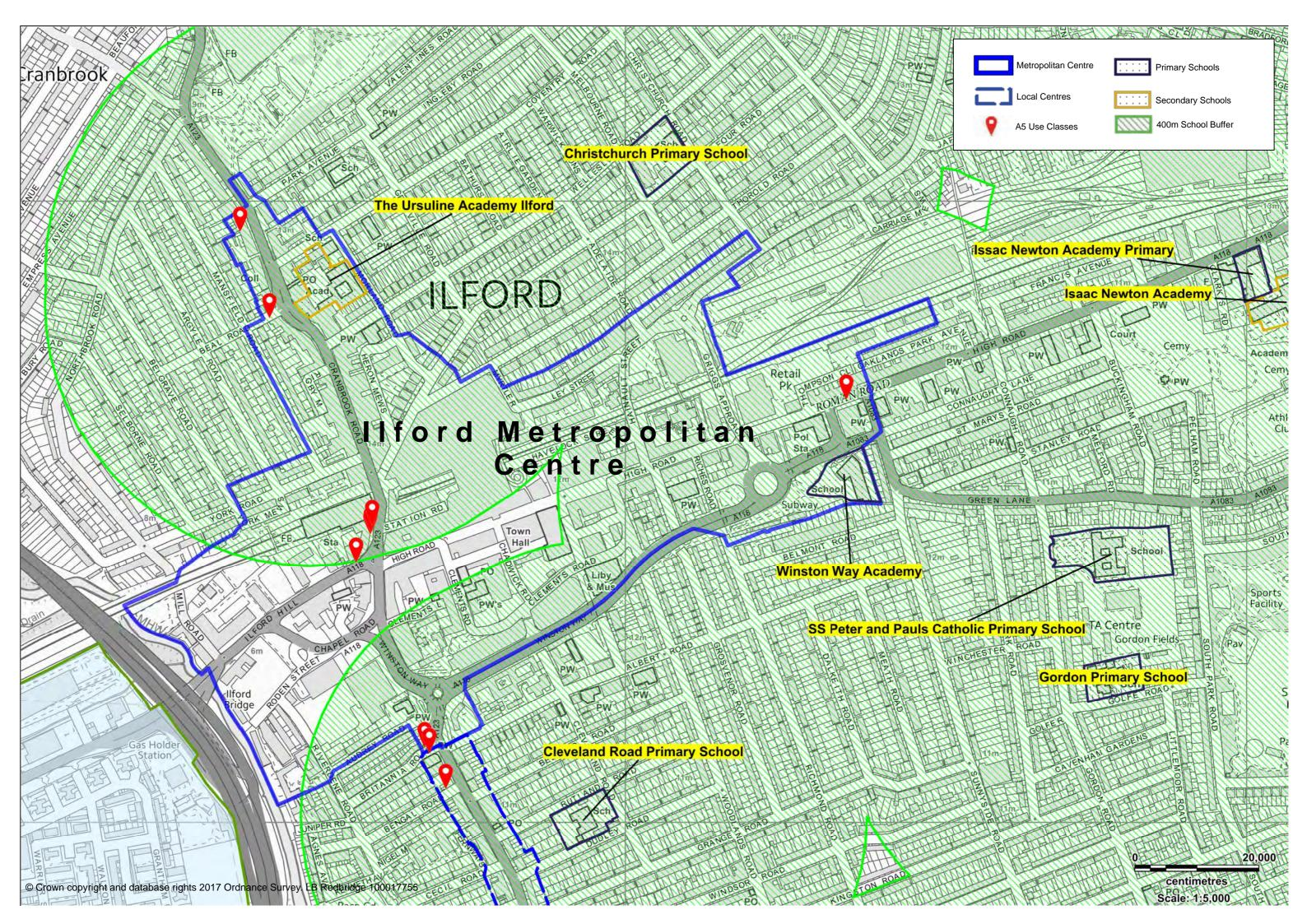
D

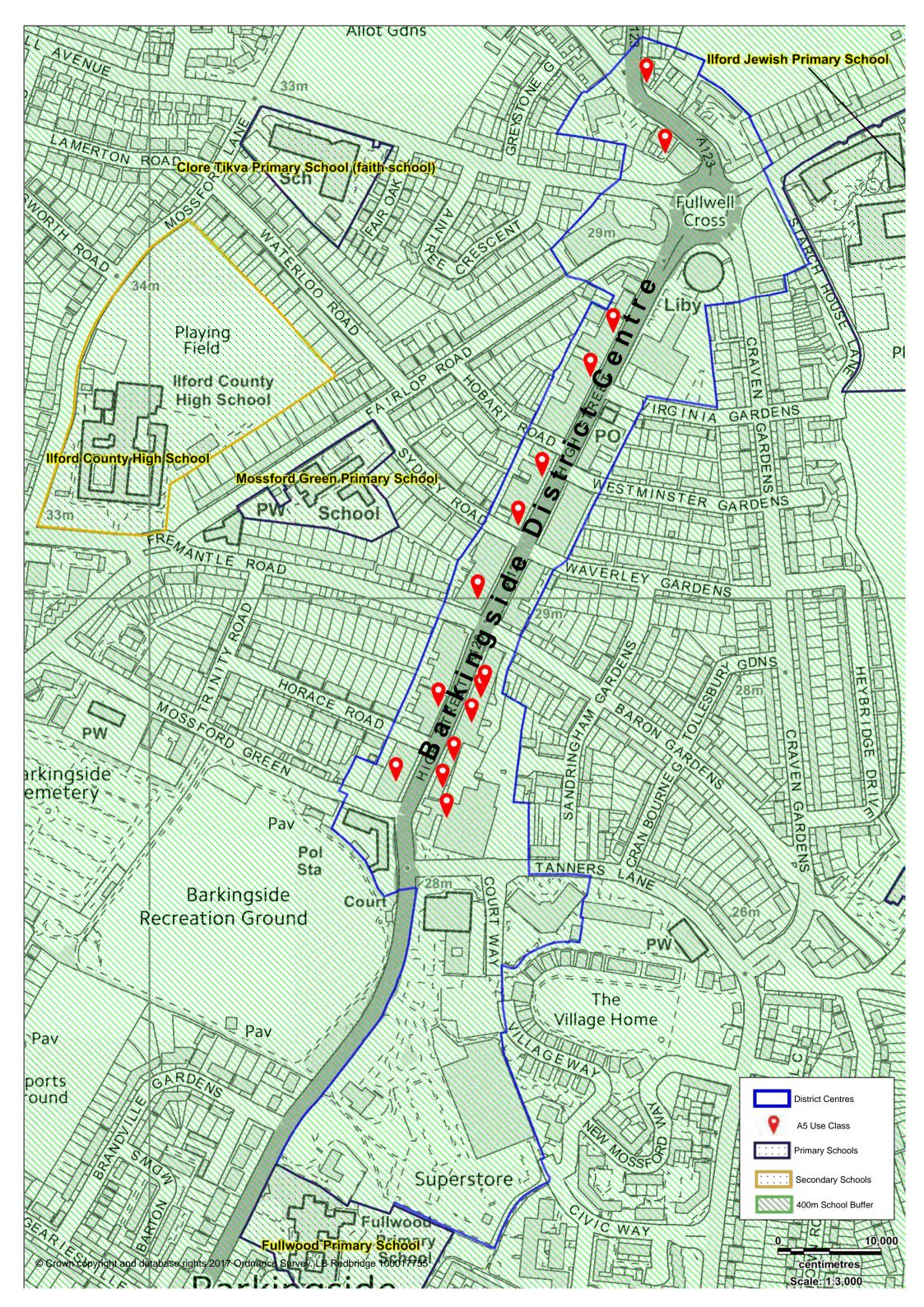
0

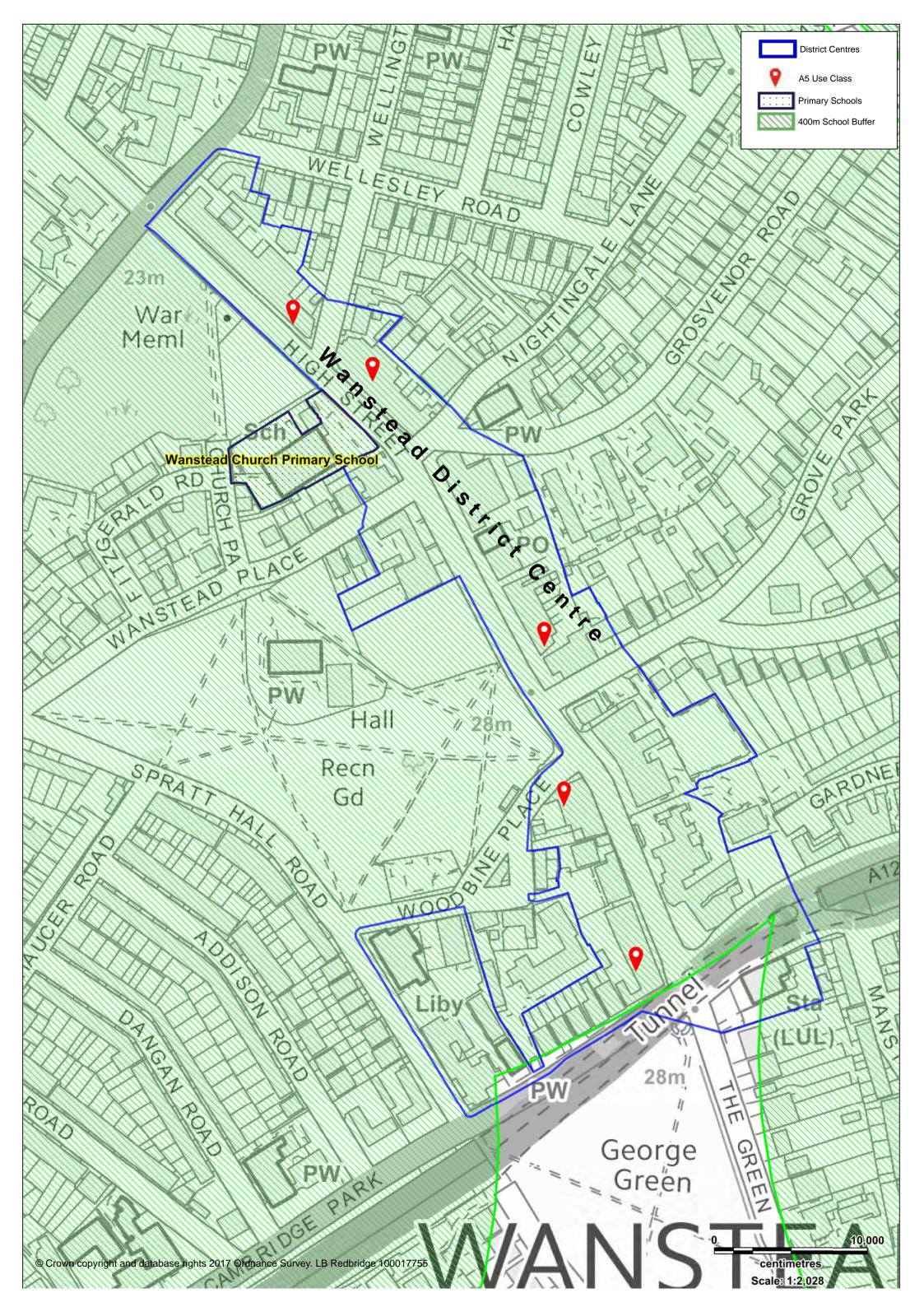
00

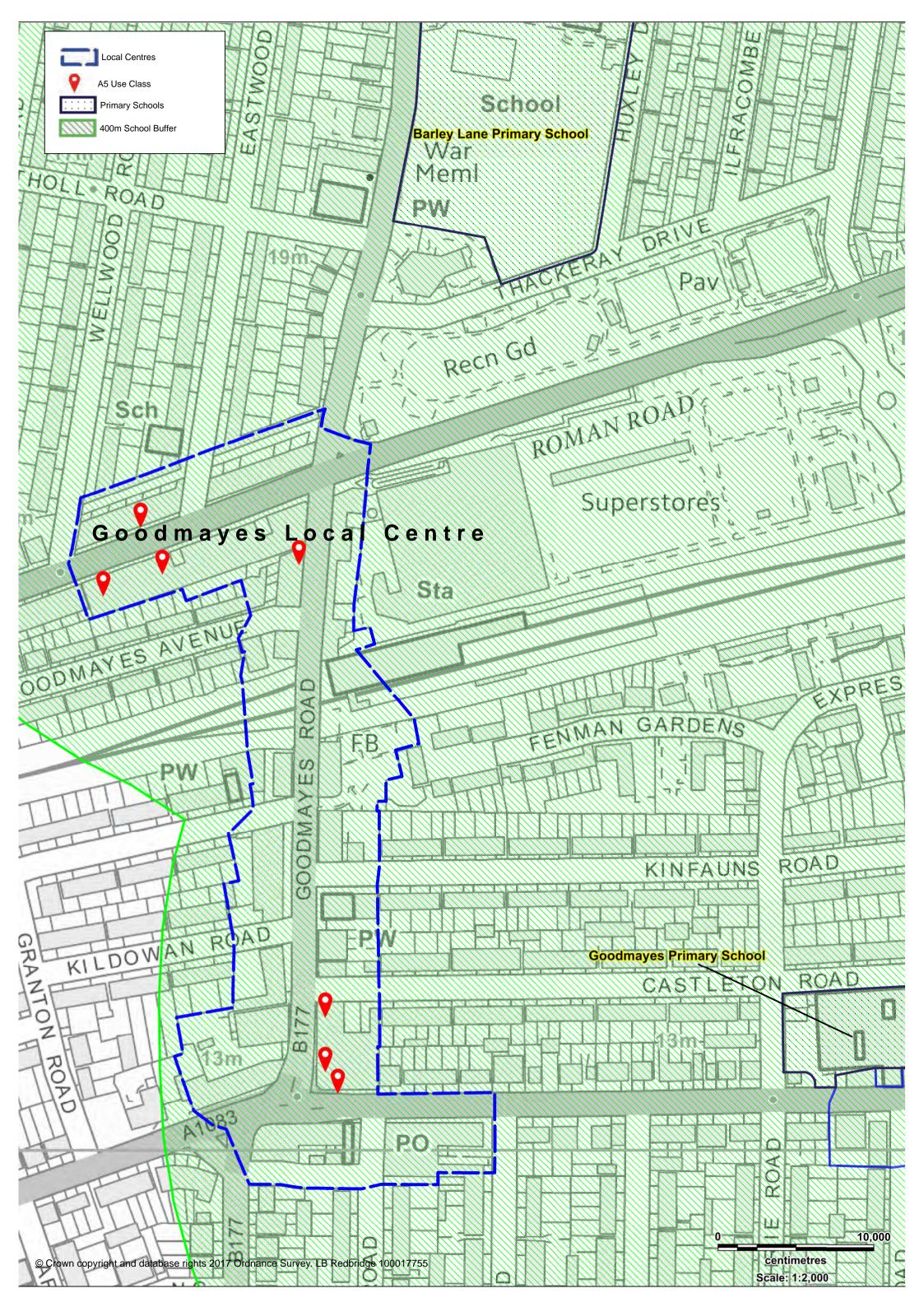
a

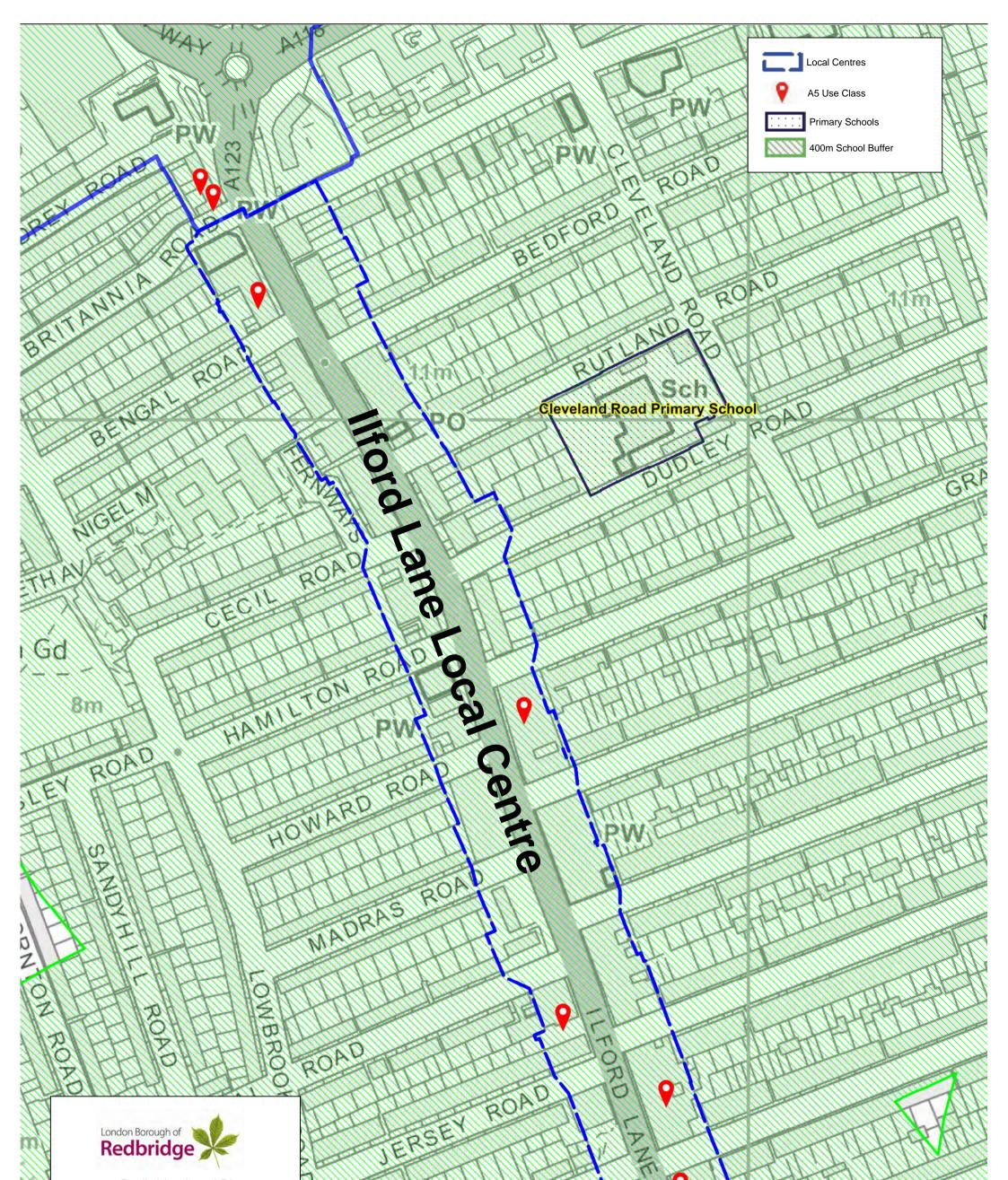
9











ANE

0

0

10,000

centimetres Scale: 1:2,000



Redbridge Local Plan 2015:2030

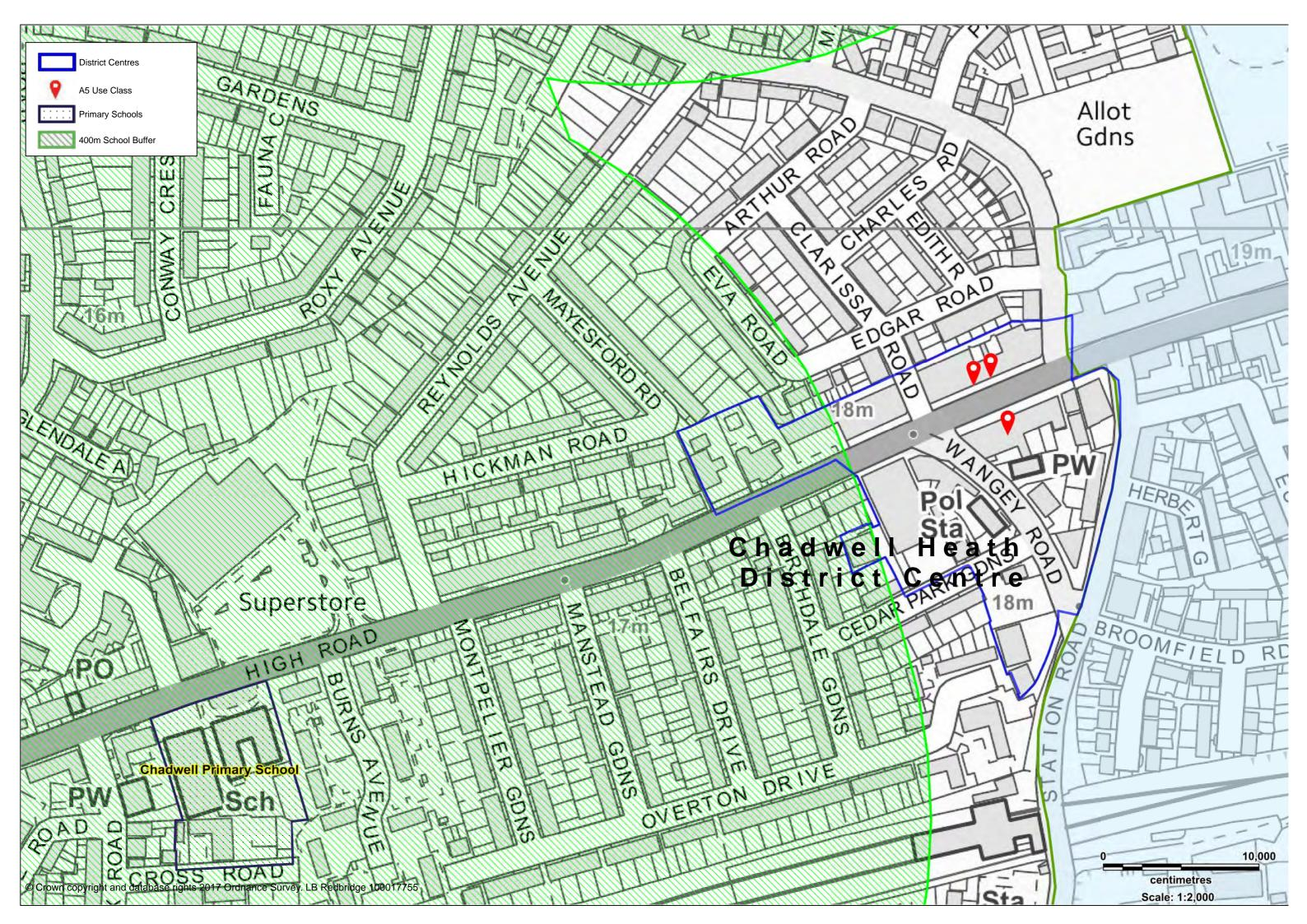
Policies Map

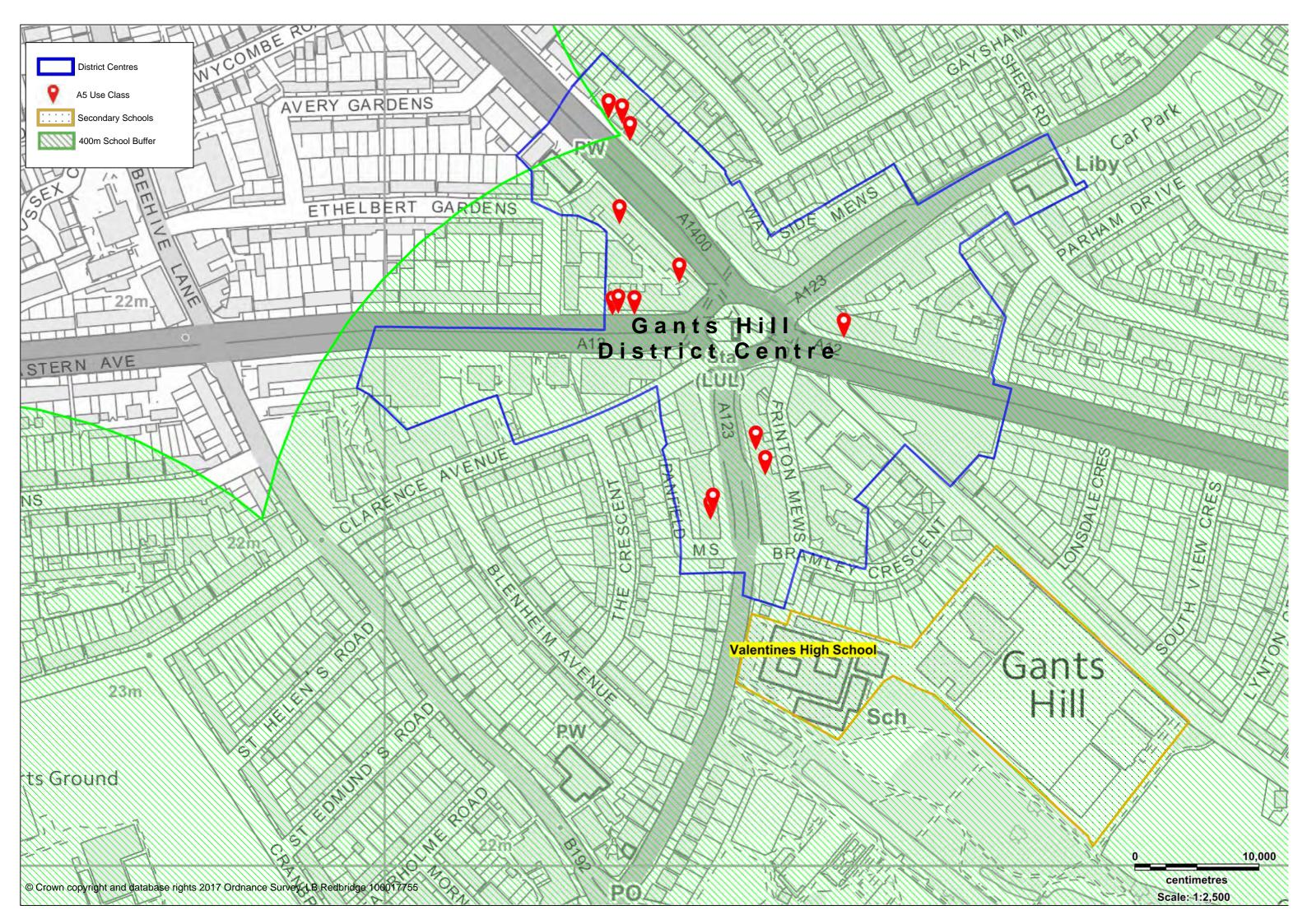
March 2017

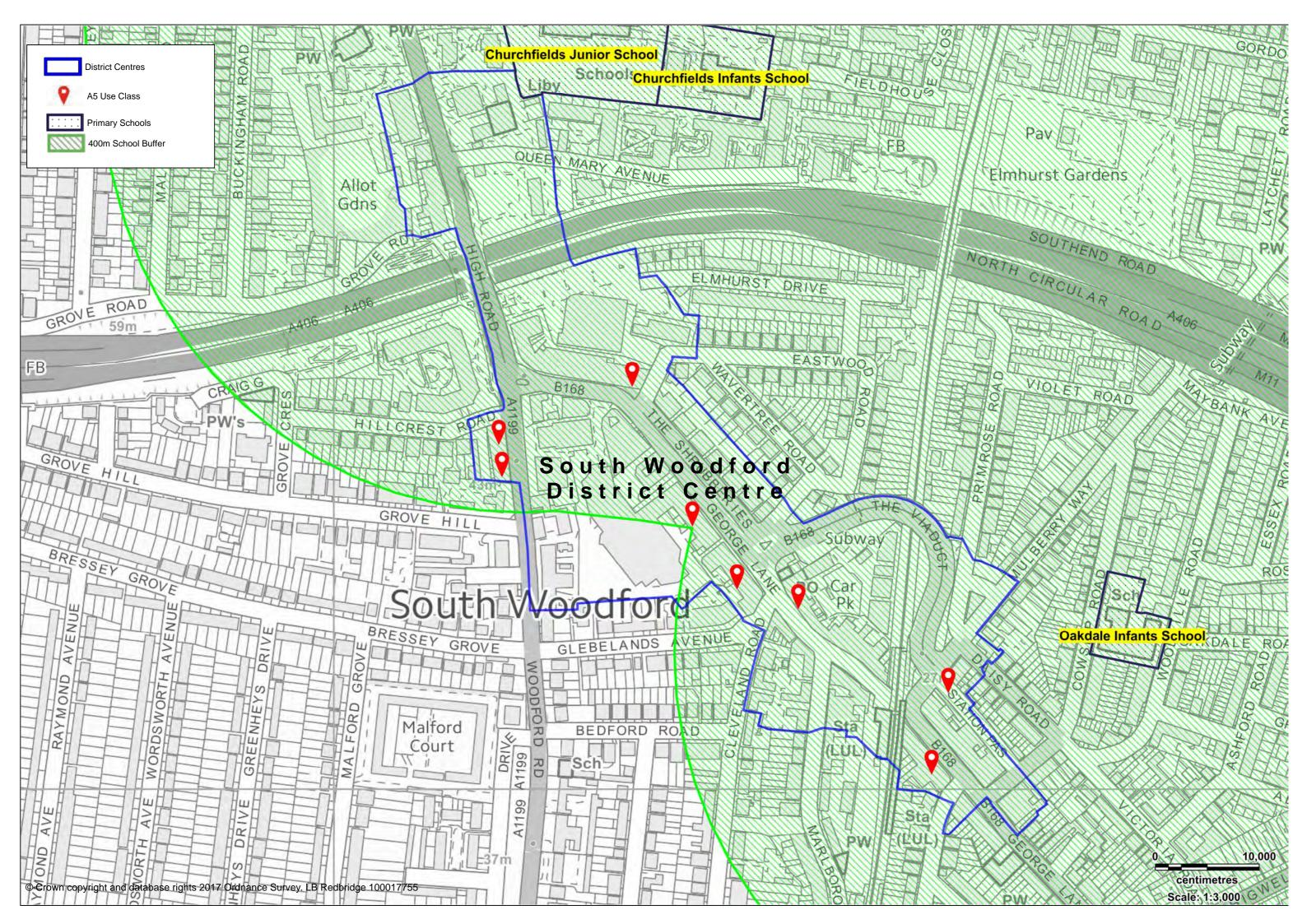
© Crown copyright and database rights 2017 Ordnance Survey. LB Redbridge 100017755

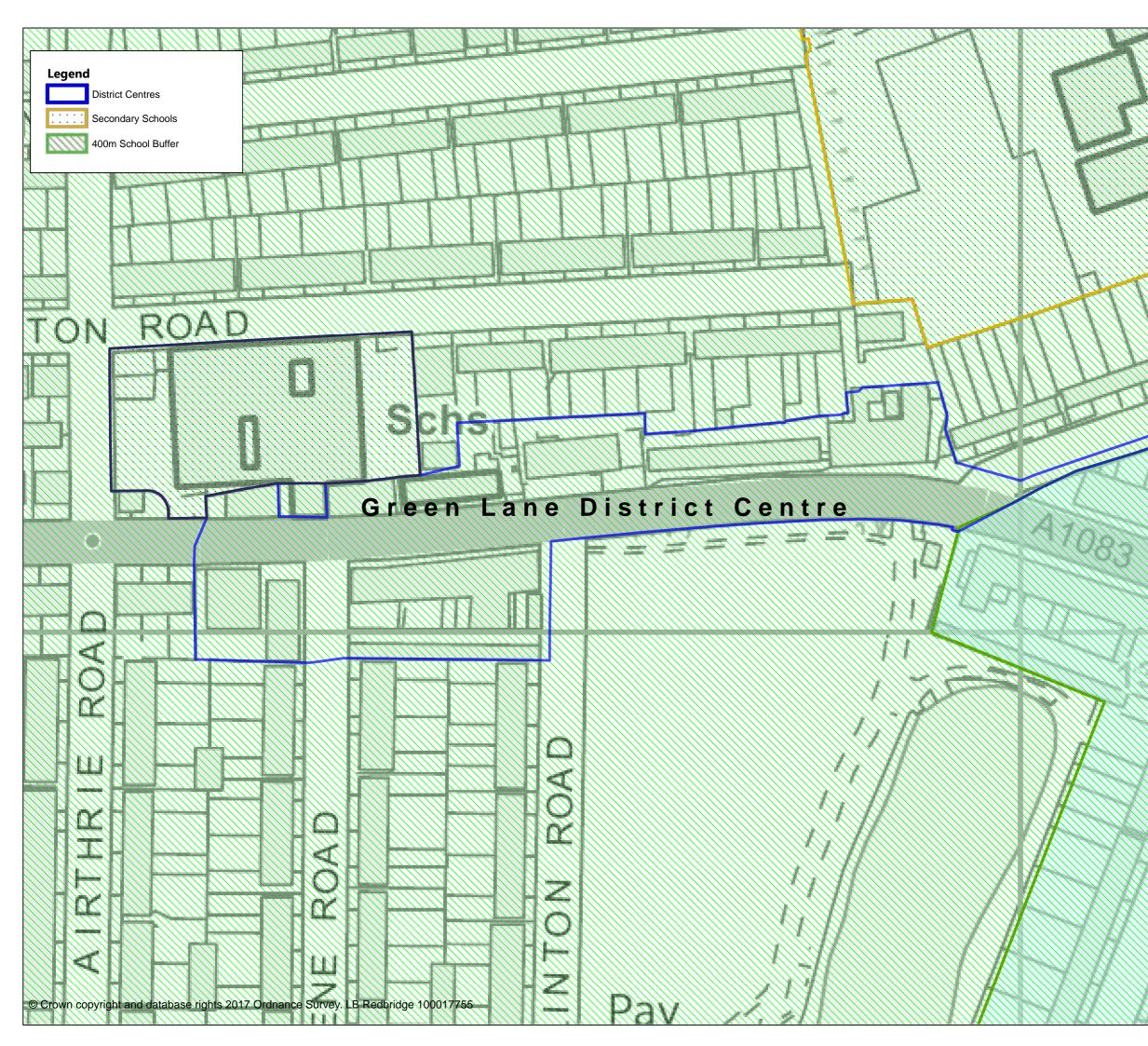
ILLE BOAD















Redbridge Local Plan 2015:2030

> Policies Map April 2017

Inset 7: Green Lane District Centre

centimetres

Scale: 1:1,250

5,000

